

Orbital Debris Quarterly News

Volume 22, Issue 2 May 2018

Inside...

2018 UN COPUOS
Meeting2
Fragmentation of
Fregat SB Upper
Stage Debris 2
C
Fragmentation of
Titan Transtage in
GEO4
DebriSat Project
DebriSat Project Enters Data
,
Enters Data Reduction and
Enters Data
Enters Data Reduction and
Enters Data Reduction and Analysis Phase4
Enters Data Reduction and Analysis Phase4
Enters Data Reduction and Analysis Phase4 Workshop Reports _6
Enters Data Reduction and Analysis Phase4 Workshop Reports _6 Space Missions



A publication of the NASA Orbital Debris Program Office

Space Debris Sensor On Orbit Status

The Space Debris Sensor (SDS), a Class 1E technical demonstrator payload, was robotically installed and activated aboard the International Space Station's (ISS's) *Columbus* module on 1 January 2018. Between activation and a failure to recover telemetry occurring on 26 January at approximately 0330 GMT, SDS gathered valuable technical data and recorded science data on 1312 acoustically-triggered events. At the current time, the SDS Engineering and Operations teams are actively engaged in troubleshooting the anomaly with support from NASA Johnson Space Center and Marshall Space Flight Center, the goal being to return SDS to service as soon as possible.

Technical data consists primarily of acoustic sensor and resistive grid measurements collected at a sampling rate of once per second. In many cases, these demonstrated better signal-to-noise performance on orbit than expected, though selected sensors do indicate signatures that may be indicative



The SDS Operations and Engineering teams recognize the significant and on-going support provided to them by the ISS Program Office, the Joint Station Local Area Network (LAN) facility, and the NASA Marshall Space Flight Center's Payload Operations and Integration Center teams.

of orbit- or ISS local environment-related influences. The 1 Hz measurements of grid electrical resistance clearly indicate both orbit day/night cycles but also an asymptotic trend toward a baseline state; this may be due to bake-out or other acclimatization of the grids in their operational environment.

Science data is composed of coupled measurements of resistive grid line breaks for sufficiently large impactors, and medium data rate (500 kHz) acoustic (vibrational) data for each acoustically-triggered event. Of the over 1300 acoustic files, approximately 400 were collected during a test of lowering sensor threshold settings as a function of sensor noise and polling to declare an event. A second subset indicate sensor threshold excursions that were likely triggered by environmental conditions. A first analysis of the remaining events indicate three (3) credible events which triggered multiple acoustic sensors sufficient to triangulate an impact location; many more events triggered one or two

> sensors insufficient to determine a location, and perhaps indicative of smaller impactors. None of the three assessed impacts triggered SDS second- or third-layer sensors, and thus are hypothesized to be small impactors on the order of 50 micrometers, close to the lower limit of SDS sensitivity. There was no change in resistance associated with any of these three impacts, again consistent with the hypothesis of a small impactor. As both the micrometeoroid and orbital debris environments follow an approximate power law relationship in this size domain, small impactors are more likely to be encountered in any environment sampling.

> The SDS team expects to resume indepth analysis of the science and technical data following the completion of current troubleshooting and payload recovery activities.

The 2018 UN COPUOS STSC Meeting



The UN Vienna International Centre, one of the four UN headquarters worldwide. Credit: UN Photo/Mark Garten

The Scientific and Technical Subcommittee (STSC) of the United Nations (UN) Committee on the Peaceful Uses of Outer Space (COPUOS) held its 55th session at the Vienna International Center from 29 January to 9 February 2018. Representatives from more than 70 COPUOS member States and a few dozen observer organizations attended the session. Bahrain, Denmark and Norway became the newest members of the Committee, increasing the COPUOS membership to 87 States. On the first day of the session, the Subcommittee officially adopted the agenda for the session, which included Space Debris, Space Weather, Near-Earth Objects, Long-Term Sustainability of Outer Space Activities (LTS), and other topics. The Subcommittee also elected Ms. Pontsho Maruping (South Africa) as its new Chair for the period 2018-2019.

Many member States expressed concerns at the challenges presented by space debris. The U.S. Statement on Space Debris emphasized the importance of the UN Space Debris Mitigation Guidelines and called on all space-faring nations, emerging space nations, international organizations, and non-government organizations around the world to implement these guidelines to limit the generation of space debris. Notable technical presentations on space debris during the session included "U.S. Space Debris Environment, Operations, and Research Updates," "Space Debris Mitigation Activities at ESA in 2017," and "The Inter-Agency Space Debris Coordination Committee (IADC) - An overview of the IADC's annual activities." All presentations are available at the UN COPUOS/ STSC website: http://www.unoosa.org/ oosa/en/ourwork/copuos/stsc/technicalpresentations.html.

Established in 2010, the LTS Working Group (WG) has made significant progress developing consensus-based voluntary bestpractice guidelines that can be implemented by States to help preserve outer space for current and future generations. The LTS WG reached a major milestone in 2016 when it finalized the first set of 12 LTS guidelines at the 59th COPUOS session (ODQN vol. 20, issue 4, October 2016, pp. 4-5). Since then, the LTSWG has continued to work on the preamble and the remaining proposed draft guidelines during the subsequent COPUOS, STSC, and special inter-sessional meetings. The LTS WG reached consensus on the preamble text and nine additional guidelines during the 2018 STSC session, a major accomplishment. The nine new guidelines are:

- Enhance the practice of registering space objects
- Provide updated contact information and share information on space objects and orbital events
- Perform conjunction assessment during all orbital phases of controlled flight
- Develop practical approaches for prelaunch conjunction assessment
- Promote and facilitate international cooperation in support of the long-term sustainability of outer space activities
- Share experience related to the long-term sustainability of outer space activities and develop new procedures, as appropriate, for information exchange
- Design and operation of space objects regardless of their physical and operational characteristics
- Take measures to address risks associated with the uncontrolled re-entry of space objects
- Observe measures of precaution when using sources of laser beams passing through outer space

Discussions will continue on the remaining seven proposed draft guidelines before the WG mandate expires at the end of the 2018 COPUOS session in June. ◆

Fragmentation of Fregat-SB Upper Stage Debris

The separable fuel/oxidizer tank discarded by a Fregat-SB upper stage fragmented on 12 February 2018 at approximately 0957GMT \pm 2 minutes; the tank is associated with the Zenit-3F launch of Angola's AngoSat 1 geosynchronous communications satellite. The object (International Designator 2017-086C, U.S. Strategic Command [USSTRATCOM] Space Surveillance Network [SSN] catalog number 43089) is described in the SSN catalog as "FREGAT DEB (TANK)," one of five debris objects initially cataloged with this launch. Four of the debris objects, piece tags D, E, F, and G, are likely the launch vehicle second stage's solid rocket motor separation caps, and are typically observed with launches of the SL-23/ Zenit-3F launch vehicle.

The Lavochkin *Fregat-SB* is based on the *Fregat* upper stage but adds a toroidal hypergolic fuel/ oxidizer tank, the *sbrasyvaemye blok bakov* (SBB) and is variously referred to as the jettisoned tanks unit (JTU) or block (JTB), as shown in Fig. 1.

The tank accommodates two fuel and two oxidizer tanks, isolated by spherical bulkheads; unfortunately, at this writing, it is not clear if these are common bulkheads, as employed in the design of the similar Briz-M upper stage's auxiliary propellant tank. The fuel is unsymmetrical dimethylhydrazine (*UDMH*) while the oxidizer is nitrogen tetroxide (N_2O_4). These hypergolic components can explode on contact, indicating a

possible failure mode. The JTU uses high pressure helium bottles to pressurize the tanks and devices to sever attachment and cabling to the *Fregat* upper stage body, perhaps indicative of additional failure modes. The reader is referred to a previous ODQN (ODQN vol. 20, Issues 1 & 2 (joint issue), April 2016, pp. 2-3) for a detailed description and illustrations of the *Fregat-SB* and SBB structures and particulars.

The SBB was in an orbit of approximately $4070 \ge 277$ km altitude and an inclination of 50.4° at the time of the event. As of 5 March 2018, four additional "FREGAT DEB" objects associated

Fragmentation

with the event have entered the public catalog; these are pieces J-M (SSN 43219-22 inclusive) and Fig. 2 depicts their orbital evolution. All display relatively large area-to-mass ratios and one (piece L) has decayed from orbit. Up to 90 pieces, however, have been observed and the reader should note that the elliptical orbit and orbit plane orientation may complicate formal cataloging. Reference 1. Marinin, I., Novosti Kosmonavtiki 2011 No. 3 (March 2011), pp. 27-28. ◆




Figure 1. Two diametrically-opposed views of the Fregat-SB upper stage stack, as displayed at the MAKS 2005 aerospace show and exposition. Note that for flight units, the SBB's toroidal tank is wrapped in gold-colored multi-layer insulation rather than the likely reflective tape depicted here [Ref. 1]. Photos courtesy Nicolas Pillet.

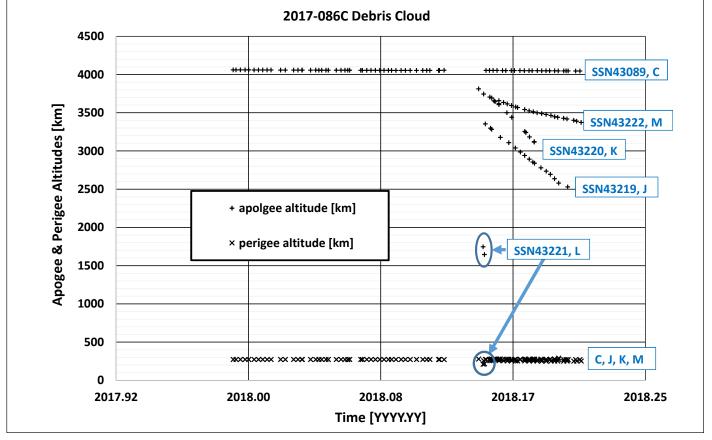


Figure 2. Orbital evolution of the cataloged SBB parent body (43089, C) and associated debris. The horizontal axis major divisions correspond to approximate calendar months of 1/12th year duration, and the event occurred at approximately 2018.116. The rate of orbital decay is indicative of a high area-to-mass (A/m) ratio object and suggestive of relatively "lightweight" debris objects, such as multi-layer insulation blankets. High A/m objects are subject to discernable radiation pressure forces in addition to atmospheric drag.

Fragmentation of Titan Transtage in GEO

In a previous ODQN (ODQN vol. 18, issue 3, July 2014, p. 2) we had reported the provisional breakup of a Titan Transtage rocket body (Space Surveillance Network [SSN] Catalog # 3692, International Designator 1969-013B) on 4 June 2014. At that time, five additional debris objects were thought to have been produced by the event; no objects entered the SSN catalog, however. Subsequent analysis conducted by US Strategic Command analysts indicated that this provisional breakup event may indeed have been an outgassing event, a rare but nonetheless recognized behavior in several rocket body classes.

A minor breakup has now been identified and associated with this rocket body. The event is estimated to have occurred at 2101 GMT on 28 February 2018, after approximately 49 years on-orbit. The rocket body was in a 6.23° inclined 37257 x 35886 km orbit. The approximately 1824 kg (dry mass) Transtage 3C-17 was the first Transtage launched to feature an active Heat Rejection System for stage thermal management and a monopropellant, anhydrous hydrazine (N_2H_4) Attitude Control System.

One fragment has been identified to date, having separated from the parent body at a relative velocity of approximately 71 m/s. Additional fragments may be cataloged in the future, and the reader is reminded that cataloging debris in the geosynchronous orbit is difficult. \blacklozenge

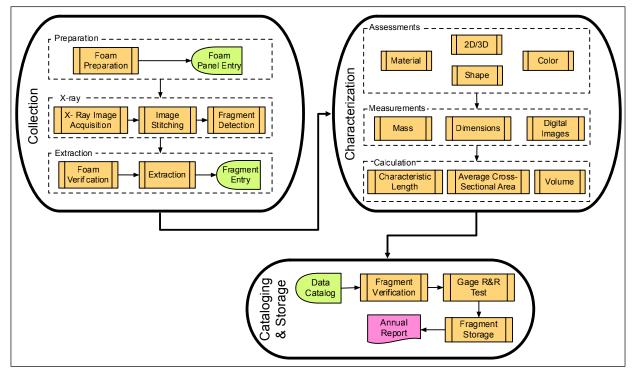
PROJECT REVIEWS

DebriSat Project Enters Data Reduction and Analysis Phase

H. COWARDIN, J.-C. LIOU, J. BACON, J. OPIELA, T. HUYNH, M. SORGE, AND N. FITZ-COY

The DebriSat project is a collaboration of the NASA Orbital Debris Program Office (ODPO), the Air Force Space and Missile Systems Center (SMC), The Aerospace Corporation (Aerospace), the University of Florida (UF), and the Air Force Arnold Engineering Development Complex (AEDC). The project has four primary goals: 1) design and fabricate a 56-kg flight-like spacecraft ("DebriSat") representative of modern spacecraft in the low Earth orbit (LEO) environment; 2) conduct a hypervelocity laboratory impact test to simulate a catastrophic fragmentation event of DebriSat; 3) collect and characterize all fragments down to 2 mm in size; and 4) use the data to improve space situational awareness applications and satellite breakup models for better orbital debris environment definition [1]. In 2014, the fabrication of DebriSat was completed and the hypervelocity laboratory impact test was successfully conducted [1]. The collection, measurement, and characterization of all fragments down to 2 mm in size has continued and plans are underway for the first set of laboratory-based radar and optical measurements to update the current radar-based Size Estimation Model (SEM) and to generate an optical SEM. The ultimate goal is to use the data and analysis to update existing breakup models used by NASA and the Department of Defense (DOD) and to support future Orbital Debris Engineering Model (ORDEM) development and damage assessments.

Motivation for the DebriSat project was provided by the need to update the Satellite Orbital Debris Characterization Impact Test (SOCIT), which was conducted by the DOD and NASA at AEDC in 1992 to support the development of



models. The primary target for SOCIT was a fully functional U.S. Navy Transit 1960's era satellite. The DOD and NASA breakup models based the on SOCIT data have supported many applications and matched on-orbit events reasonably well over the years [1].

satellite breakup

As new materials and construction techniques are developed for modern satellites, there is a corresponding need

Figure 1. Collection-Characterization-Cataloging and Storage.

continued on page 5

DebriSat Project

continued from page 4

for new laboratory-based tests to acquire data to extend and improve existing DOD and NASA breakup models. The need for such tests also is justified by observed discrepancies between model predictions and observations of fragments generated from the breakup of modern satellites, including the Iridium 33 and Fengyun 1-C [2].

To support updates to break-up models, engineering models, and damage assessments the process is broken into three phases: collection, characterization, and verification, including measurement accuracy and repeatability (see Fig. 1) [3]. The collection stage entailed preparing the soft catch panels used to minimize secondary damage during the impact test for x-ray imaging, which is used to locate and extract embedded fragments. The soft catch arena was arranged with stacks of increasing density panels such that the lowest density was closest to the impact region. DebriSat used panels of three densities (low, medium, and high): 0.048, 0.096, and 0.193 g/cm³. The panel stacks were about 25- to 60-cm thick, depending on the position inside the test chamber. The table shows the status of the extraction process as of publication.

Table - Panel Summary as of February 2018

Density Type	Number of Panels					
PREPARATION						
All densities, full panels	382/588					
All densities, broken panels	161					
X-RAY IMAGING						
All densities	296/382					
EXTRACTION						
All densities	282/296					
Low density	78					
Medium density	156					
High density	48					

The next step is fragment characterization. This process involves qualitative and quantitative assessments, both of which are crucial to analyzing the entire fragment population involved in a simulated LEO breakup event. The characterization process is broken into three major categories: assessment, measurement, and calculation. The initial characterization step involves assessing each uniquely identified fragment in terms of material, shape, color, and which imaging system the fragment qualifies for: two-dimensional (2D) or three-dimensional (3D) imaging. The 2D imaging system is primarily designed for flat objects, i.e., those with a third dimension (height) that is negligible in comparison to the other two dimensions. The 3D imager is for larger objects that exceed the 2D imager threshold. Three dimensional imaging requires more time than the 2D system for data acquisition.

Mass and dimension measurements are directly acquired from the mass instrumentation and imaging system. The characteristic length, average cross-sectional area, and volume are all derived quantities

stored with the uniquely identified fragment, as well as the images that were used in the 2D or 3D imaging process. To date, there are over 164,000 fragments collected with 143,680 currently recorded in the database. Historical growth of the number of collected and recorded fragments since the impact test is shown in Fig. 2. The original pre-impact-test estimate using the NASA breakup model predicted the number of 2 mm (and larger) fragments to be approximately 85,000, but this number has already been exceeded. The estimated number of fragments is now expected to surpass 250,000 (a factor of \sim 3 times the original estimate).

As the characterization process continues, subsets of the fragments will be selected for additional measurements in laboratory facilities. Using laboratory radar and optical facilities to collect ground-based sensor data will aid in the data interpretation used to create and update size estimation models.

Research also is underway at The Aerospace Corporation to quantify the effects of surface deposition on debris undergoing hyper-velocity impacts at various pressures to understand how albedo may vary due to environmental factors. Albedo, a measure of reflective efficiency, is a key term used in the current optical estimation of debris size from telescope data; therefore, employing various laboratory analyses will help refine the size estimates used in the development of the orbital debris engineering models.

The plan for laboratory measurements includes acquiring laboratory radar and optical measurements on the same DebriSat fragments. Measurements will be taken at multiple aspect angles over a large radar frequency sweep (2.4 - 18 GHz) and will cover a full optical broadband spectrum (300-1100 nm). The data will enable a

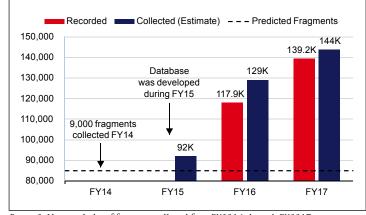


Figure 2. Historical plot of fragments collected from FY2014 through FY2017.

comparative analysis between materials, shapes, and radar and optical signatures to improve multiple models. This will produce better size estimates of breakup fragments from space obejcts using modern materials. Compared to previous measurements that were conducted in the early 1990s, the larger sample set also promises greater confidence in the results.

Moving forward, the data from the laboratory analyses and parameters provided from the DebriSat charaterization process (refer to Fig. 1) will be used to update the NASA Standard Satellite Breakup Model (SSBM) and the DOD IMPACT model, which rely on accurate assessments of the fragments' size, mass, and the area-to-mass ratio distributions. In addition, the DebriSat data also will be used to develop bulk density and shape distributions for future ORDEM updates. These effects can be incorporated into ballistic limit equations to improve the fidelity of orbital debris impact risks assessments for space missions. Work currently is underway to investigate the shape effect using hypervelocity impact tests and hydrocode simulations.

<u>References</u>

1. Liou, J.-C., *et. al.* "Successful Hypervelocity Impacts of DebrisLV and DebriSat," *Orbital Debris Quarterly News*, vol. 18, issue 3, pp. 3-6, (2014).

2. Liou, J.-C. "An Update on Recent Major Breakup Fragments," *Orbital Debris Quarterly News*, vol. 13, issue 3, pp. 5-6, (2009).

3. Rivero, M., *et al.* "DebriSat Fragment Characterization System and Processing Status," IAC-16.A6.2.8x35593, 67th International Astronautical Congress, International Astronautical Federation, (2016). ◆

WORKSHOP REPORTS

The 4th International Space Debris Re-entry Workshop, 28 February – 1 March 2018, ESA/ESOC, Darmstadt, Germany

The 4th International Space Debris Re-entry Workshop was held from 28 February to 1 March in Darmstadt, Germany.

The workshop was hosted and run by Stijn Lemmens (ESA/ESOC Space Debris Office [OPS-GR]) with presentations covering a range of space debris topics. The first day was divided into three main sessions: "Orbital Lifetime Estimation," "Re-entry Prediction with Uncertainties," and "Re-entry Predictions on Catalogue Level." Day two included four main sessions: "Lower Thermosphere Orbit Observations and Orbit & Attitude Determination," "Atmospheric Break-up Physics: Experimentations," "Atmospheric Break-up Physics: Modelling," and "Re-entry Footprint Analysis." As of mid-March, all 37 workshop presentations were available at: <u>https://reentry.</u> esoc.esa.int/home/workshop.

The NASA Orbital Debris Program Office (ODPO) participated in the "Atmospheric Breakup Physics: Modeling" session with a presentation titled "ORSAT Modeling and Assessment." It provided an overview of the Object Reentry & Survivability Analysis Tool (ORSAT) including how ODPO uses it to assess NASA satellite mission compliance with reentry risk requirements.

Several presentations were of particular note given recent research interests within ODPO. One example is E. Stevenson's (ESA) presentation "Comparison of Atmosphere Models for Atmospheric Predictions" in which the predictive performance of atmospheric models used for orbital lifetime estimations was compared. Others are "Possible applications of AMOS meteor all-sky system for space debris reentry events detection and analysis" by J. Silha (Comenious University in Bratislava) and "PRISMA, an Italian all-sky camera surveillance network" by D. Gardiol (Istituto Nazionale di Astrofisica), which both present the potential for a large network of cameras that could be used to track space debris. Several presentations on reentry experiments may also be of interest to ODQN readers. The "Demise Observation Capsule: Development Status" by

T. Watts (Science [&] Technology Corporation, S[&]T) presented an overview of a reentry capsule that has on-board data recorders and sensors to capture reentry data that could potentially be used for reentry analysis validation. In addition, several presentations focused on destructive tests and analysis of spacecraft components in reentry environments that provide some insight into the physical response of the components in representative aerothermal environments.

The 4th International Space Debris Re-entry Workshop was a valuable opportunity for representatives from many national space organizations to assemble and discuss modeling capabilities and the latest research interests. Stijn Lemmens concluded the meeting by noting the quality of work presented and the general enthusiasm of the industry to minimize uncertainties associated with space debris reentry.

4

The 5th Annual Spacecraft Anomalies and Failures Workshop, 12-13 December, 2017 Chantilly, Virginia, USA

The 5th Annual Spacecraft Anomalies and Failures (SCAF) Workshop, co-sponsored by NASA and the U.S. National Reconnaissance Office (NRO), was held 12-13 December, 2017, in Chantilly, VA. It was attended by about 100 participants about equally split between government and industry. Over 20 presentations covered a diverse set of topics, but all discussions focused on how people, processes, and technologies may be leveraged to identify, characterize, and attribute anomalies of spacecraft as being caused by manmade or natural effects. However, this year emphasized that attribution (determining the root cause by component/ subsystem) is manifested in validation of environmental and failure models; feedback into design and parts selection; and insights into vulnerability models. In other words, it is not sufficient to document lessons learned; we must "transform" lessons learned into the new context

to fully exploit previous experiences to achieve these multiple benefits.

A desired outcome of a SCAF Workshop is to generate actionable items and this year it resulted in two major efforts:

• A definition is needed for "anomalies." The draft definition states that an anomaly is a functional perturbation to a satellite component, subsystem, or system that can be traced to a manmade or natural trigger.

Even if the "anomaly" was expected, it is still an anomaly to the operations of that part of the satellite since these events aid not only in anomaly attribution but also model validation, design/parts refinement, and component/system vulnerability assessments. It was suggested that a draft "how to deal with satellite anomalies" as a best practice white paper or standard would be a valuable contribution to the community. A preliminary guideline for anomaly reporting has been drafted and is be refined. A copy is available from the ODQN editorial team upon request.

Next year, the workshop will strive to include more presentations from commercial operators, discuss policy on both days, include wider applications of artificial intelligence, include ground systems in the discussion of anomalies/failures of space systems, examine how human errors can manifest at many points along the life cycle of a satellite (not just operations), and report on technical "mysteries" solved during SCAF Workshop deliberations.

UPCOMING MEETINGS

25-27 June 2018: 5th Workshop on Space Debris Modeling and Remediation, Paris, France

CNES Headquarters will host the 5th Workshop on Space Debris Modeling and Remediation. Topics are anticipated to include, but are not necessarily limited to, modeling, including specificities coming from small satellites and constellations; high level actions and road-maps associated with debris remediation; remediation system studies, including those relative to small debris; design of specific concepts, including new ideas relative to just-in-time collision avoidance and proposals devoted to large constellations and small satellites; concepts derived from current space tugs initiatives; GNC aspects, rendezvous sensors and algorithms, de-spin, control during de-boost; and policy, economics, insurance, intellectual property, national security, and international cooperation aspects of debris remediation. The abstract submission deadline passed on 15 March 2018. Additional information about the conference can be requested from Christophe Bonnal at CNES.

14-22 July 2018: COSPAR 2018, Pasadena, CA, USA

The 42nd Assembly of the Committee on Space Research (COSPAR) Scientific will convene in the Pasadena Convention Center on Saturday, 14 July 2018 and run through Sunday, 22 July. This assembly marks the 60th year of COSPAR. The COSPAR panel Potentially Environmentally Detrimental Activities in Space (PEDAS) will conduct a program entitled "Space Debris – Providing the Scientific Foundation for Action." PEDAS.1 sessions will include advances in ground- and space-based measurements of the orbital debris environment, micrometeoroid and orbital debris environment modeling, risk assessment, mitigation and remediation, hypervelocity impact range developments, and protection. The abstract submission deadline passed on 9 February 2018. Please see the COSPAR website at <u>https://cosparhq.cnes.</u> <u>fr/content/cospar-2018</u> and the Assembly website at <u>http://cospar2018.org/</u> for further information.

4-9 August 2018: 32nd Annual Small Satellite Conference, Logan, UT, USA

Utah State University (USU) and the AIAA will sponsor the 32nd Annual AIAA/ USU Conference on Small Satellites at the university's Logan campus, Utah, USA. With the theme of "Delivering Mission Success," the 32nd conference will explore new technologies, design methods, processes, operational constructs, and activities that enhance the probability of success for small satellite missions. Session topics include assuring the space ecosystem, which will emphasize the interplay of small satellites and mission success to the sustainability of space, space situational awareness, space traffic management, and licensing and regulation. The abstract submission deadline passed on 8 February 2018. Additional information about the conference is available at <u>https://</u><u>www.smallsat.org</u>.

11-14 September 2018: 19th Advanced Maui Optical and Space Surveillance Technologies Conference, Maui, Hawaii (USA)

The technical program of the 19th Advanced Maui Optical and Space Surveillance Technologies Conference (AMOS) is anticipated to focus on subjects that are mission critical to Space Situational Awareness. The technical sessions include papers and posters on Orbital Debris, Space Situational Awareness, Adaptive Optics & Imaging, Astrodynamics, Non-resolved Object Characterization, and related topics. Additional information about the conference is available at <u>https://amostech.com</u> and this announcement will be updated in the ODQN as details become available.

1-5 October 2018: 69th International Astronautical Congress (IAC), Bremen, Germany

The IAC will convene in Bremen in 2018 with a theme of "IAC 2018 – involving everyone." The IAA will organize the 16th Symposium on Space Debris as session A6 during the congress. Nine dedicated sessions are planned to cover all aspects of orbital debris activities, including measurements, modeling, hypervelocity impact, mitigation, remediation, and policy/legal/economic challenges for environment management. An additional joint session with the section C1.7 Astrodynamics will be conducted. The abstract submission deadline passed on 28 February 2018. Additional information for the 2018 IAC is available at: https://www.iac2018.org/.

SATELLITE BOX SCORE

(as of 04 April 2018, cataloged by the U.S. SPACE SURVEILLANCE NETWORK)

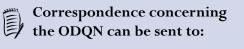
Country/ Organization	Payloads*	Rocket Bodies & Debris	Total	
CHINA	289	3603	3892	
CIS	1519	4995	6514	
ESA	81	55	136	
FRANCE	64	482	546	
INDIA	88	117	205	
JAPAN	172	106	278	
USA	1670	4685	6355	
OTHER	883	113	996	
TOTAL	4766	14156	18922	

* active and defunct

Visit the NASA Orbital Debris Program Office Website <u>www.orbitaldebris.jsc.nasa.gov</u>

Technical Editor Phillip Anz-Meador, Ph.D.

> Managing Editor Debi Shoots



NASA Johnson Space Center The Orbital Debris Program Office Attn: JE104/Debi Shoots Houston, TX 77058

<u>debra.d.shoots@nasa.gov</u>

National Aeronautics and Space Administration Lyndon B. Johnson Space Center 2101 NASA Parkway Houston, TX 77058 www.nasa.gov

http://orbitaldebris.jsc.nasa.gov/

INTERNATIONAL SPACE MISSIONS

01 January – 31 March 2018

InternationPaymaSummaSumma (No.)Summa (No								
International DesignatorPaylandsConstruit OpenantAttenue (KN)Attenue (KN)Attenue (KN)Attenue (KN)Charland (KN)Calination (KN) <th< td=""><td></td><td></td><td>~ .</td><td>Perigee</td><td>Apogee</td><td></td><td></td><td>Other</td></th<>			~ .	Perigee	Apogee			Other
OriginationOrigination(RM)		Payloads						Cataloged
DBISADE DB	Designator		Organization	(KM)	(KM)	(DEG)		Debris
DBISADE DB	2018 0014	115.4. 280	116	NO EI	EMENTS A		0	0
DiskepsSUPPARTYCHINA15131.427.6.4DiskepsBEDOU IMACHINA15111.4225.515.97.6.40DiskepsDiskepsDiskepsSin11.421.5111.511.400DiskepsDiskepsDiskepsDiskepsSin11.411.40000DiskepsIKANCARTOSATCHINA4705007.7.10000DiskepsIKANCHINA4705007.7.110.00000DiskepsXAXANANC2CHINA4725487.7.510000DiskepsZHOUTANIC CCHINA5255487.7.5100 <td></td> <td></td> <td></td> <td></td> <td>1</td> <td>1</td> <td></td> <td></td>					1	1		
Displamin 2015-0014Displamin CHITNACHITNA 2015ZistySiztySiztyTTTTDisplamin Displa		SUPERVIEW-1 03					1	+
DBL-004. DBL-005.CLAR DATTORN T.F Baddinou-cheasts NDB.A Verous 99 511 97.5 1 1 DBL-005.AL USA 231 USA NO ELIMETS VIL BALL 0 0 DBL-006.AL IKM.2 CHINA 90 911 97.3 0 4 DBL-006.AL XEXA DAPAN 497 500 97.4 1 0 DBL-006.AL XEXANDAC2 CHINA 522 548 97.5 1 0 DBL-006.AL SHINS CO-0(RIN 22) CHINA 522 548 97.5 0 0 DBL-007.AL DBL-007.AL URA 505 82.9 2 0 0 DBL-007.AL DBL-007.AL DBL-007.AL DBL-007.AL NOW PONER 0 0 0 DBL-007.AL DBL-007.AL DBL-007.AL DBL-007.AL NOW PONER 0 0 0 DBL-007.AL DBL-007.AL DBL-007.AL DBL-007.AL NOW PONER 0 0 0 0 </td <td></td> <td></td> <td></td> <td></td> <td></td> <td></td> <td>2</td> <td>0</td>							2	0
DisbornOutcomeVarionVa								
2018-096A LKW-3 CHINA 490 501 97.3 00 4.1 2018-096A ASNARO-2 JAPAN 677 500 77.4 1 1 2018-096A XIAOXIANC 2 CHINA 523 548 77.5 1.1 0 2018-096A SHIRSCO-1 (USA 22) USA NOE 548 77.5 0 0 2018-096A SBIRS GRO - (USA 22) USA NOE 543 82.9 2 0 0 2018-007A DOVE FROSER USA 795 642 35.0 1 0 0 2018-017A MURANARA 797 622 35.0 1 0 0 2018-017A WERA 1A CHINA 797 622 35.0 1 0 0 2018-017A MURANARANORIX CHINA 797 622 35.0 1 0 2018-017A SES FRO 77.5 70.7 3 1 0				505	511	97.5	1	1
2018-007A ASNARO-2 JAPN 97 90 97.4 1 1 2018-006A XIAXIANCI, XIAXIANCI, SUB-006C CHINA 523 549 77.5 1 0 2018-006C KEPIER-0(RIP) QUANTUTONCI CHINA 527 548 77.5 1 0 0 2018-007A SBIRS GEO 4 (USA 222) UISA NO ELEXENTS VIE 0 0 2018-007A DUV FOONER USA 77.5 643 52.9 2 0 2018-007A DUV FOONER USA 77.5 664 32.0 0 0 2018-017A WEINA 1A CHINA 757 662 35.0 1 0 2018-017A MUGANANOR CHINA 757 662 35.0 1 0 2018-017A MUGANANOR CHINA 757 662 35.0 1 0 2018-017A MUGANANOR SIS NO 15.0 15.0 1 0 <	2018-005A	USA 281	USA	NO EL	EMENTS A	VAILABLE	0	0
NIMONIANG 2 CHINA ZIMONIANG 2 CHINA CHINA S25 S25 S48 75,5 1 0 2015-0680 KIPLEK-O (KIPY) QUANTUNCA 1 CHINA S26 S25 S48 75,5 1 0 2015-0690 JULIN-01-66 CHINA S10 S27 S48 75,5 0 0 2015-0690 SHIBS GEO (LISA 22) USA NO LFLMENTN SVALLABLE 0 0 2015-0604 SHIBS GEO (LISA 22) USA 499 S4 82.9 2 0 2015-0107 HUMANITY STAR USA 499 S14 82.9 1 0 2015-011A WEINA IA CHINA 577 602 15.0 1 0 2015-011A WEINA IA CHINA 578 601 35.0 1 0 2015-012A ALVAH 1 LIKA S8 NOT 509 75.5 1 1 0 2015-013A EAGO/CONSATI S8 NOT 509 75.5 1 0	2018-006A	LKW-3	CHINA	490	501	97.3	0	4
DID-098A Z016-008 XIAOXIANG 2 Z016-008 CHINAL Z016-008 SZ2 S48 97.5 25 1 0 D016-008 KIPPLE-O (KIPP) QUANTUNG 1 QUANTUNG 1 QU			JAPAN					1
Diblematy Key Less O (KLPP) CANADA 526 549 97.5 Version Diblematy JILN 00.00 CHINA 520 548 97.5 Version Diblematy JILN 00.00 CHINA 520 546 97.5 Version Diblematy JILN 00.00 CHINA 520 546 82.3 J Diblematy DOVE PORTER IKA 690 514 82.3 J Diblematy HUMANITY STAR NWEZALAND 777 622 35.0 I 0 Diblematy VAGCAN-NE CHINA 597 602 35.0 I 0 Diblematy VAGCAN-NE CHINA 597 601 35.0 I I Diblematy SISIA SIS NULL SISIA 507 509 77.3 I 1 Diblematy Kakoo MIS-Y RIISSIA 507 509 77.3 I 1 0 Diblematy Kakoo MIS-			-				1	0
2016-0080 Dill-0080 QUANTUTÖNG Í JILN-01-07 CHIPA CHIPA SIG 127 548 97.5 545 1 0 0 2018-010A WUNANUTY STAR BUAGAN-30 M CHINA CHINA 597 602 15.0 1 1 1 2018-012A AUAGAN-30 M CHINA 597 602 15.0 1								
2016-009AJILN-01-08CHIPA53051597.597.52018-000ADOUTP PIONER LEMUR ANENIAL DIS-000CUSA20066. 48.2.92.202018-000CLEMUR ANENIAL LEMUR ANENIAL DIS-000CUSA49953482.902018-000FHUMANITY STAR HUMANITY STARUSA USA49953482.902018-010FHUMANITY STAR HUMANITY STARCHINA STA59760253.0102018-011AVEINA IA VAOGAN-0KCHINA CHINA59760253.0102018-011AVAOGAN-0K CANS-0KCHINA CHINA59760253.0102018-012ASISLIXANIT SANOTSISSOT SANOT97.51102018-012ASISLIXANIT SANOTRINSSIA SANOTSOT SANOT97.51002018-012AKANOPUS-Y 1 SANOTRINSSIA RINSSIASOT SANOT97.31002018-012AKANOPUS-Y 1 SANOTCHINA RINSSIA480510 S7.377.3102018-013AKANOPUS-Y 1 SANOTCHINA RINSSIA481510 S7.377.3102018-013CCHINA SIAANIT-1CHINA RINSSIA481510 S7.377.3102018-013CCHINA SIAANIT-1JARON RINST481510 S7.377.3012018-013CCHINA SIAANIT-1<								
2018-000, 20								
D01-010C 2015-010F 2015-010F 2015-010F 2015-010F 2015-010F 2015-011A 2015-011A 2015-011A 2015-011A 2015-011C 2015-012A 							0	0
D015-000C D015-001C LEMUR 2 MARSHALL LAMUR 71 LIAMN-AT. USA USA USA USA D015-0016 482 H99 534 H82 54 82.9 H28					1			
2016-010F 2018-011A 2018-011BHUMANITY STAR VADGAN-30 K VADGAN-30 K CHINA 2018-011DNEW ZALAND 2018-011D177 2018-011A 2018-011D2018-011A 2018-011DWERA IA 2018-011A 2018-011AOP 2018-012A 2018-012A002018-012A 2018-012AALYANI J SES IAILKE SES SES IASES 2018-012ANEW CUTETTO EV 2018-012A102018-012A 2018-014AKANOPUIS-V4 SES IASISSNEW CUTETTO EV 2018-014A102018-014A 2018-014AKANOPUIS-V4 SEG INTER 2018-014ARUSSIA 2018-014A507 2018-014A97.3 2018-014A002018-014A 2018-015CCHINANUL-1 2018-015CCHINA 2018-015C1018-014A97.3 2018-015C0002018-015C 2018-015CCHINANUL-1 2018-015CCHINA 2018-015C450 2018-015C97.3 2018-015C0002018-015C 2018-015COBJECT B 2018-015CBEDO 2018-015C451 2018-015C97.3 2018-015C0002018-015C 2018-015COBJECT G 2018-015CTBD 2018-015C451 2018-015C0.0002018-015C 2018-015COBJECT G 2018-015CTBD 2018-015C451 2018-015C0002018-015C 2018-015COBJECT G 2018-014ATBD 2018-014A162 2018-014A0002018-015C 2018-015COBJECT G 2018-014ATBD 2018-014A162 2018-014A0002018-014A<	2018-010C	LEMUR 2 MARSHALL	USA	489	534	82.9	2	0
2018-011A 2018-011BYUGGAN-30 K YAGGAN-30 K CHINACHINA 398602 601 35.035.0102018-011A 2018-012AALYAH 3 SISALIA SISLINA SISASISEN RUTET-GI12018-012A 2018-012AALYAH 3 SISALIA SISALIA SISAEN RUTET-GI102018-012A 2018-014A CHINASISA-16(COVSAT-1 SISASISA RUSSIASISA SIGCOVSAT-1SISA SIGCOVSAT-1O02018-014A 2018-014C-K 2018-014C-KSISA-16(COVSAT-1 Sadditional-small statilitiesTIDSISA SIGCOVSISA SIGCOV002018-015A 2018-015AGONX+A CHINA COURCET G COURCET G COURCET G COURCET G COURCET G DISD-SISARUSSIA SIGCOVSISA SIGCOV002018-015C 2018-015C 2018-015C DISD-SISACHINA CHINA COURCET G COURCET G COURCET G DISD-SISA SIGCOVARCN ARCN ARS481 SIGO SISA510 SISA77.3 SIGOV02018-015C 2018-015C 2018-015C 2018-015C DISD-SISA DISD-SISACHINA SISA483 SIGO SIGOV102018-015C 2018-015C 2018-015CCHINA SISA21549 SISA55.0 SIGOV202018-015A 2018-015C 2018-015AFIGOVAL-A CHINA 215021549 SISA55.0 SIGOVAL-A202018-016A 2018-015AFIGOVAL-A CHINA 215021549 SISA55.0 SIGOVAL-A2002018-026A 2018-015APICORESS M-GON								
Dills-011B 2018-011CYAOGAN-30 K YAOGAN-30 MCHINA CHINA598604151.012018-011D 2018-011DYAOGAN-30 MCHINA SIS59760235.0112018-012A 2018-012AALYAH 3 SIS 14UA SISEN ROUTTO-CEO SIS 14102018-012A 2018-014ASIS 14-GOVSAF-1SISNO ELEMENTS VILLABLE EN ROUTTO-CEO102018-014A 2018-014BKANOPUS-Y 3 RMINIARUSSIA TO50997.5002018-014C 2018-015CCRIMANUL1CHINA 48448651197.3002018-015C 2018-015CCRIMANUL1CHINA 48451097.3002018-015C 2018-015CCOMX4-BDEN 48151097.3002018-015C 2018-015CCOMX4-BDEN 48151097.3002018-015C 2018-015CCOMX4-BDEN 48148151097.3002018-015C 2018-015CCOMX4-BDEN 48148151097.30002018-015C 2018-015KDIRICTG TELAROADENER/ALCON 9HUSA UBANHELCOCHINE (MARUN)10002018-012ATELAROADENER/ALCON 9HUSA USA446515.01002018-012ADENO 4JAPAN133162430.91002018-012ADENO 4JAPAN1331626100				-			1	0
D018-011DVAOGAN-30 MCHINA57760251.0112018-012BALYH 3LIABFINOTETCON112018-014ASES 14SESNO ELEMENTATION102018-014AKANOPUS-Y3RUISSIA50750997.5102018-014AKANOPUS-Y3RUISSIA50250897.5112018-014CRUISSIA50750997.510002018-014CRUISSIA50050197.311112018-014CRUISSIA701100000002018-015CCOMX-BDEN48151097.3100002018-015FGOMX-ADEN48151097.31000 </td <td></td> <td></td> <td></td> <td></td> <td></td> <td></td> <td>•</td> <td></td>							•	
$ \begin{array}{ c c c c c c c c c c c c c c c c c c c$								
2018-012B ISE 14 SES EX ROUTE TO CO I I 2018-013A SES-16/GOVSAE-1 SES NO ELEMENTS WALLABLE I 0 2018-014A KANOPULS-Y3 RUSSIA 507 509 97.5 I 0 2018-014C KANOPULS-Y3 RUSSIA 507 509 97.5 I 0 2018-014C RAdditional small satellites TBD 97.5 503 97.2 0 0 2018-015C ZHANGZHENC-1 CHINA 486 510 97.3 0 0 2018-015C GOMX4-B DEN 481 510 97.3 0 0 2018-015F GOMX4-A DEN 481 510 97.3 0 0 2018-015F OBJECT J TBD 481 510 97.3 0 0 2018-016A TRICOM-IR (TASUKI) JAPAN 183 1624 30.9 1 0 2018-016A BEIDOU 3M5 CHINA <								
2018-014A 2018-014/B 2018-0162-K 2018-015A KANOPUS-V 4 S additional small settilites TBD S02 509 97.5 57.5 Fight settilites 2018-015A 2018-015A FENGMANIL-1 0308-015B CHINA 486 511 97.3 57.3 0 0 2018-015B OBJECT B TBD 492 503 97.2 57.3 0 0 2018-015D NUSAT 4 ARKO 484 510 97.3 57.3 0 0 2018-015F GOMX+A DEN 481 510 97.3 57.3 0 0 2018-015F GOMX+A DEN 481 510 97.3 57.3 0 0 2018-015F OBJECT 1 TBD 452 499 97.5 57.3 0 0 2018-015K NUSAT 5 ARKON 448 510 97.3 0 0 2018-017A TESLA ROADSTER/FALCON 9H USA HE CHINA 21507 2159 55.0 2 0 2018-017A TESLA ROADSTER/FALCON 9H USA 498 519							1	1
1018-014-K B additionalmal and arellites FRUSTA B additional and arellites 502 508 97.5 97.5 2018-014-K B additional and arellites TBD 492 503 77.2 0 0 2018-015A CHINAG/LENG-1 CHINA 496 511 97.3 1 1 2018-015C CHINAG/LENG-1 CHINA 493 510 77.3 1 1 2018-015C GOMX-LA DEN 481 510 77.3 1 1 2018-015C OBJECT 6 TBD 432 509 72.2 1 1 0 2018-015C OBJECT 7 TBD 432 499 77.3 1 0 0 2018-015C NUSAT 5 ARGN 483 510 77.5 1 0 0 2018-015C NUSAT 5 ARGN 1624 30.9 7.5 1 0 0 2018-012A FROGRESS MS-08 RUSSIA 403 406 51.6 1		SES-16/GOVSAT-1		NO EL	EMENTS A	VAILABLE	1	0
1018-014-K B additionalmal and arellites FRUSTA B additional and arellites 502 508 97.5 97.5 2018-014-K B additional and arellites TBD 492 503 77.2 0 0 2018-015A CHINAG/LENG-1 CHINA 496 511 97.3 1 1 2018-015C CHINAG/LENG-1 CHINA 493 510 77.3 1 1 2018-015C GOMX-LA DEN 481 510 77.3 1 1 2018-015C OBJECT 6 TBD 432 509 72.2 1 1 0 2018-015C OBJECT 7 TBD 432 499 77.3 1 0 0 2018-015C NUSAT 5 ARGN 483 510 77.5 1 0 0 2018-015C NUSAT 5 ARGN 1624 30.9 7.5 1 0 0 2018-012A FROGRESS MS-08 RUSSIA 403 406 51.6 1	2018-014A	KANOPUS-V 3	RUSSIA	507	509	97.5		
	2018-014B		RUSSIA	502	508	97.5		
2018-015B OBJECT B TBD 492 503 97.2 1 2018-015C ZHANGZHENG-1 CHINA 489 517 97.3 1 1 2018-015D NUSAT 4 ARGN 481 510 97.3 1 1 2018-015F GOMX4-A DEN 481 510 97.3 1 1 2018-015F GOMX4-A DEN 481 510 97.3 1 0 2018-015F SHADNIAN XING CHINA 482 499 97.5 1 0 2018-015A TESLA ROADSTER/FALCON 9H USA HELDOCENTRUC ORIF 0 0 2018-015B BEIDOU 3M5 CHINA 21507 215.49 55.0 2 0 2018-015B BEIDOU 3M6 CHINA 21507 215.9 55.0 2 0 2018-02A PROCRESS MS-08 RUSA1 403 406 51.6 1 0 2018-02A GOES S USA <td< td=""><td></td><td></td><td></td><td></td><td></td><td></td><td></td><td></td></td<>								
2018-015C ZHANCZHENG-1 0308-015C CHINA AM 489 517 97.3 7.3 Formation of the state of the							0	0
$\begin{array}{ c c c c c c c c c c c c c c c c c c c$								
2018-015F 2018-015G 2018-015G 2018-015HGOMX4-A OBJECT J OBJECT J OBJECT J OBJECT J OBJECT J OBJECT J TBD481 452 452 TBD ARGN510 452 459 451097.3 97.32018-015H 2018-015HSHAONIAN NING OBJECT J OBJECT J OBJECT J OBJECT J D18-015ACHINA ARGN482 452 450 450510 97.397.32018-016ATRICOM-IR (TASUKI)JAPAN BEIDOU 3M6181 CHINA1624 21507 2150730.9 2153102018-016A 2018-016ABEIDOU 3M6 BEIDOU 3M6CHINA CHINA21507 21507 2153215502102018-02A 2018-02APRZ TINTIN A USASPAIN USA 498519 519 51997.50102018-02A 2018-02APRZ TINTIN BUSA USA 498498 518517 57597.50102018-02A 2018-02ATINTIN B USAUSA USA 498498 51957.50102018-02A 2018-02AGOES SUSA USA35778 4770.0102018-02A 2018-02AOBE FM15 O 31B DISA 2018-02A35785 40.00.0102018-02A 2018-02AOBE FM14 O 31B 2018-02AOBE FM14 30B 80623669 80610.1102018-02A 2018-02AOBE FM14 O 31B 2018-02AOBE FM14 30B 8062318 8062318 8062318 8062318 8062316 318012018-02A		NUSAT 4						
$ \begin{array}{ c c c c c c c c c c c c c c c c c c c$								
2018-017A TESLA ROADSTER/FALCON 9H USA HELJCENTRIC ORBIT 0 0 2018-018A BEIDOU 3M5 CHINA 21507 21549 55.0 2 0 2018-018A BEIDOU 3M6 CHINA 21507 21533 55.0 2 0 2018-020A PROGRESS MS-08 RUSSIA 403 406 51.6 1 0 2018-020A PAZ SPAIN 507 510 97.5 1 0 2018-020A TINTIN A USA 498 519 97.5 1 0 2018-021A GOS C-6 JAPAN NO ELEMENTS AVAILABLE 1 2 2018-023A HISPASAT 30W-6 SPAIN 35786 35798 0.0 1 0 2018-023A OB FM15 O3B 8062 8070 0.1 1 0 2018-024A OB JECT A CHINA 488 502 97.3 0 1 2018-024A OBJECT A CHINA <t< td=""><td></td><td></td><td></td><td></td><td></td><td></td><td>1</td><td>0</td></t<>							1	0
2018-018A 2018-018B BEIDOU 3M5 BEIDOU 3M6 CHINA CHINA 21507 21533 21549 55.0 2 0 2018-019A PROGRESS MS-08 RUSSIA 403 406 51.6 1 0 2018-019A PROGRESS MS-08 RUSSIA 403 406 51.6 1 0 2018-020B TINTIN A USA 498 519 97.5 1 0 2018-020C TINTIN B USA 498 518 97.5 1 0 2018-021A IGS O-6 JAPAN NO EI-MENTS-VAILABLE 1 2 2018-023A GOES S USA 35778 35795 0.0 1 0 2018-023A PIDDSAT USA 187 22205 27.1 1 0 2018-024B O3B FM15 O3B 8062 8069 0.1 0 1 0 2018-024A O3B FM14 O3B 8062 8069 0.1 0 1 0 2018-025A								
2018-018B BEIDOU 3M6 CHINA 21503 21533 55.0 2018-019A PROGRESS MS-08 RUSSIA 403 406 51.6 1 0 2018-020A PAZ SPAIN 507 510 97.5 1 0 2018-020C TINTIN A USA 498 518 97.5 1 0 2018-021A IGS O-6 JAPAN NOELEMENTS ALLABLE 1 2 2018-021A GOES S USA 35778 575 0.0 1 0 2018-021A OGES S USA 15778 35795 0.0 1 0 2018-021A OGB FM15 O3B 8062 8070 0.1 1 0 2018-024A O3B FM15 O3B 8062 8069 0.1 0 1 0 2018-024A O3B FM13 O3B 8062 8069 0.1 0 1 0 2018-024A OBJECT A CHINA 218 <td></td> <td></td> <td></td> <td></td> <td></td> <td></td> <td></td> <td></td>								
2018-020A PAZ SPAIN 507 510 97.5 1 0 2018-020B TINTIN A USA 498 518 97.5 1 0 2018-020C TINTIN B USA 498 518 97.5 1 0 2018-021A IGS O-6 JAPAN NO ELEMENTS VAILABLE 1 2 2018-023A HISPAST 30W-6 SPAIN 35778 50.0 1 0 2018-023A PODSAT USA 187 22205 27.1 1 0 2018-024A O3B FM16 O3B 8062 8070 0.1 1 0 2018-024A O3B FM16 O3B 8062 8069 0.1 0 1 0 2018-024A OB FM13 O3B 8062 8069 0.1 0 1 0 2018-025A OBJECT A CHINA 443 406 51.6 1 0 2018-025A COSMOS 2525 RUSSIA							-	
2018-020B TINTIN A USA 498 519 97.5 2018-020C TINTIN B USA 498 518 97.5 1 2 2018-020C TINTIN B USA 498 519 97.5 1 2 2018-021A IGS 0-6 JAPAN NO ELEMENTS AVAILABLE 1 2 2018-023A GOES S USA 35778 35786 0.0 1 0 2018-023B PODSAT USA 187 22205 27.1 1 0 2018-024A O3B FM15 O3B 8062 8070 0.1 1 0 2018-024B O3B FM13 O3B 8062 8069 0.1 0 1 0 2018-025A OBJECT A CHINA 488 502 97.3 0 1 0 2018-025A OBJECT A CHINA 2152 21538 55.0 2 0 0 2018-025A COSMOS 2525 RUSSIA	2018-019A	PROGRESS MS-08	RUSSIA	403	406	51.6	1	0
$\begin{array}{ c c c c c c c c c c c c c c c c c c c$	2018-020A	PAZ	SPAIN	507	510	97.5	1	0
2018-021A IGS O-6 JAPAN NO ELEMENTS AVAILABLE 1 2 2018-022A GOES S USA 35778 35795 0.0 1 0 2018-023A HISPASAT 30W-6 SPAIN 35786 35788 0.0 1 0 2018-023A PODSAT USA 187 22205 27.1 1 0 2018-024A O3B FM15 O3B 8062 8070 0.1 1 0 2018-024A O3B FM16 O3B 8062 8069 0.1 0 1 0 2018-024D O3B FM13 O3B 8062 8069 0.1 0 1 0 2018-025A OBJECT A CHINA 488 502 97.3 0 1 0 2018-025A OSYUZ MS-08 RUSSIA 403 406 51.6 1 0 2018-028A COSMOS 2525 RUSSIA 315 318 96.6 1 0 2018-029B </td <td></td> <td></td> <td></td> <td></td> <td></td> <td></td> <td></td> <td></td>								
2018-022A GOES S USA 35778 35795 0.0 1 0 2018-023A HISPASAT 30W-6 SPAIN 35786 35788 0.0 1 0 2018-023B PODSAT USA 187 22205 27.1 1 0 2018-024A O3B FM15 O3B 8062 8070 0.1 1 0 2018-024B O3B FM16 O3B 8062 8070 0.1 1 0 2018-024D O3B FM13 O3B 8062 8069 0.1 1 0 2018-024A O3B FM13 O3B 8062 8069 0.1 1 0 2018-025A OBJECT A CHINA 488 502 97.3 0 1 2018-026A SOYUZ MS-08 RUSSIA 403 406 51.6 1 0 2018-028A COSMOS 2525 RUSSIA 315 318 96.6 1 0 2018-029B BEIDOU 3M7							_	
2018-023A 2018-023B HISPASAT 30W-6 PODSAT SPAIN USA 15786 187 0.00000000000000000000000000000000000			-			1		
2018-023B IMPODSAT USA 187 22205 27.1 1 0 2018-023B O3B FM15 O3B 8062 8070 0.1 1 0 2018-024A O3B FM16 O3B 8062 8070 0.1 1 0 2018-024D O3B FM14 O3B 8062 8069 0.1 0 1 2018-024D O3B FM13 O3B 8062 8069 0.1 0 1 2018-024D O3B FM13 O3B 8062 8069 0.1 0 1 2018-024D O3B FM13 O3B 8062 8069 0.1 0 1 2018-025A OBJECT A CHINA 488 502 97.3 0 1 2018-025A OSYUZ MS-08 RUSSIA 315 318 96.6 1 0 2018-025A COSMOS 2525 RUSSIA 315 318 96.6 1 0 2018-030A IRIDIUM 148							-	
2018-024B O3B FM16 O3B 8062 8070 0.1 2018-024D O3B FM13 O3B 8062 8069 0.1 2018-024D O3B FM13 O3B 8062 8069 0.1 2018-024D O3B FM13 O3B 8062 8069 0.1 2018-025A OBJECT A CHINA 488 502 97.3 0 1 2018-026A SOYUZ MS-08 RUSSIA 403 406 51.6 1 0 2018-027A GSAT 6A INDIA EN ROUTETO GEO* 1 0 2018-028A COSMOS 2525 RUSSIA 315 318 96.6 1 0 2018-029A BEIDOU 3M7 CHINA 21523 255.0 2 0 2018-029A BEIDOU 3M8 CHINA 21543 22192 55.0 2 0 2018-030A IRIDIUM 148 USA 607 626 86.7 0 0 2018-030E IRIDIUM 145	2010 02511			33700			1	0
							1	0
$ \begin{array}{ c c c c c c c c c c c c c c c c c c c$	2018-024B	O3B FM16	O3B	8062	8070	0.1		
2018-026A SOYUZ MS-08 RUSSIA 403 406 51.6 1 0 2018-027A GSAT 6A INDIA ENROUTETUGEO* 1 0 2018-028A COSMOS 2525 RUSSIA 315 318 96.6 1 0 2018-029A BEIDOU 3M7 CHINA 21522 21538 55.0 2 0 2018-029B BEIDOU 3M8 CHINA 21523 22192 55.0 2 0 2018-030A IRIDIUM 148 USA 607 626 86.7 0 0 2018-030B IRIDIUM 149 USA 608 626 86.7 0 0 2018-030C IRIDIUM 149 USA 607 626 86.7 0 0 2018-030C IRIDIUM 145 USA 607 626 86.7 0 0 2018-030F IRIDIUM 145 USA 607 626 86.7 0 0 0 0 0 0 0 <td></td> <td></td> <td></td> <td></td> <td></td> <td></td> <td></td> <td></td>								
$\begin{array}{c c c c c c c c c c c c c c c c c c c $	2018-025A	OBJECT A	CHINA	488	502	97.3	0	1
$\begin{array}{c c c c c c c c c c c c c c c c c c c $	2018-026A	SOYUZ MS-08	RUSSIA	403	406	51.6	1	0
2018-028A COSMOS 2525 RUSSIA 315 318 96.6 1 0 2018-029A BEIDOU 3M7 CHINA 21522 21538 55.0 2 0 2018-029B BEIDOU 3M7 CHINA 21522 21538 55.0 2 0 2018-030A IRIDIUM 148 USA 607 626 86.7 0 0 2018-030B IRIDIUM 149 USA 608 626 86.7 0 0 2018-030C IRIDIUM 149 USA 608 626 86.7 0 0 2018-030D IRIDIUM 145 USA 608 626 86.7 0 0 2018-030E IRIDIUM 140 USA 607 626 86.7 0 0 2018-030G IRIDIUM 144 USA 607 626 86.7 0 0 0 0 0 0 0 0 0 0 0 0 0 0 0				EN		l	1	0
2018-029B BEIDOU 3M8 CHINA 21543 22192 55.0 2018-030A IRIDIUM 148 USA 607 626 86.7 0 0 2018-030B IRIDIUM 149 USA 608 626 86.7 0 0 2018-030C IRIDIUM 147 USA 608 626 86.7 0 0 2018-030C IRIDIUM 157 USA 608 626 86.7 0 0 2018-030C IRIDIUM 140 USA 607 626 86.7 0 0 2018-030E IRIDIUM 145 USA 607 626 86.7 0 0 2018-030G IRIDIUM 145 USA 607 626 86.7 0 0 2018-030G IRIDIUM 144 USA 607 626 86.7 0 0 0 0 0 0 0 0 0 0 0 0 0 0 0 0 0 0	2018-028A	COSMOS 2525	RUSSIA	315	318	96.6	1	0
2018-030A IRIDIUM 148 USA 607 626 86.7 0 0 2018-030B IRIDIUM 149 USA 608 626 86.7 0 0 2018-030C IRIDIUM 147 USA 608 626 86.7 0 0 2018-030C IRIDIUM 157 USA 608 626 86.7 0 0 2018-030D IRIDIUM 140 USA 607 626 86.7 0 0 2018-030F IRIDIUM 145 USA 607 626 86.7 0 0 2018-030F IRIDIUM 145 USA 607 626 86.7 0 0 2018-030F IRIDIUM 145 USA 608 627 86.7 0 0 0 2018-030H IRIDIUM 142 USA 607 626 86.7 0 0 0 0 0 0 0 0 0 0 0 0 0 0 0	2018-029A			21522	21538		2	0
2018-030B IRIDIUM 149 USA 608 626 86.7 2018-030C IRIDIUM 157 USA 608 626 86.7 2018-030D IRIDIUM 140 USA 607 626 86.7 2018-030D IRIDIUM 145 USA 607 626 86.7 2018-030F IRIDIUM 145 USA 607 626 86.7 2018-030F IRIDIUM 144 USA 608 627 86.7 2018-030G IRIDIUM 144 USA 608 627 86.7 2018-030J IRIDIUM 144 USA 607 626 86.7 2018-030J IRIDIUM 143 USA 653 670 86.6 2018-030K IRIDIUM 143 USA 634 642 98.0 2018-031B OBJECT B CHINA 639 642 98.0 2018-031C OBJECT C CHINA 639 642 98.0 2018-031C OBJECT D CHINA 639 642								
2018-030C IRIDIUM 157 USA 608 626 86.7 2018-030D IRIDIUM 140 USA 607 626 86.7 2018-030E IRIDIUM 145 USA 607 626 86.7 2018-030E IRIDIUM 145 USA 607 626 86.7 2018-030F IRIDIUM 145 USA 608 627 86.7 2018-030G IRIDIUM 144 USA 607 626 86.7 2018-030G IRIDIUM 144 USA 607 626 86.7 2018-030J IRIDIUM 143 USA 607 626 86.7 2018-030J IRIDIUM 143 USA 607 626 86.7 2018-030K IRIDIUM 143 USA 653 670 86.6 2018-031A OBJECT A CHINA 639 643 98.0 2018-031C OBJECT B CHINA 639 642 98.0 2018-031C OBJECT C CHINA 639 642							0	0
2018-030E IRIDIUM 145 USA 607 626 86.7 2018-030F IRIDIUM 146 USA 608 627 86.7 2018-030G IRIDIUM 144 USA 607 626 86.7 2018-030G IRIDIUM 144 USA 608 627 86.7 2018-030J IRIDIUM 150 USA 608 627 86.7 2018-030J IRIDIUM 142 USA 607 626 86.7 2018-030J IRIDIUM 143 USA 653 670 86.6 2018-031K OBJECT A CHINA 639 643 98.0 2018-031B OBJECT B CHINA 639 642 98.0 2018-031C OBJECT C CHINA 639 642 98.0 2018-031E OBJECT D CHINA 639 642 98.0 2018-031E OBJECT E CHINA 631 697 98.0	2018-030C	IRIDIUM 157	USA	608	626	86.7		
2018-030F IRIDIUM 146 USA 608 627 86.7 2018-030G IRIDIUM 144 USA 607 626 86.7 2018-030G IRIDIUM 150 USA 607 626 86.7 2018-030H IRIDIUM 150 USA 608 627 86.7 2018-030K IRIDIUM 142 USA 607 626 86.7 2018-030K IRIDIUM 143 USA 653 670 86.6 2018-031A OBJECT A CHINA 639 643 98.0 2018-031C OBJECT B CHINA 639 642 98.0 2018-031C OBJECT C CHINA 631 697 98.0 2018-031E OBJECT D CHINA 631 697 98.0						86.7		
2018-030H IRIDIUM 150 USA 608 627 86.7 2018-030J IRIDIUM 142 USA 607 626 86.7 2018-030K IRIDIUM 143 USA 607 626 86.7 2018-031A OBJECT A CHINA 633 670 86.6 2018-031B OBJECT B CHINA 634 642 98.0 2018-031C OBJECT C CHINA 639 642 98.0 2018-031C OBJECT D CHINA 639 642 98.0 2018-031E OBJECT C CHINA 639 642 98.0	2018-030F	IRIDIUM 146	USA	608	627	86.7		
2018-030J IRIDIUM 142 USA 607 626 86.7 2018-030K IRIDIUM 143 USA 653 670 86.6 2018-031A OBJECT A CHINA 639 643 98.0 2018-031B OBJECT B CHINA 634 642 98.0 2018-031C OBJECT C CHINA 639 642 98.0 2018-031D OBJECT D CHINA 639 642 98.0 2018-031E OBJECT D CHINA 631 647 98.0								
2018-031A OBJECT A CHINA 639 643 98.0 2018-031B OBJECT B CHINA 634 642 98.0 2018-031C OBJECT C CHINA 639 642 98.0 2018-031D OBJECT D CHINA 639 642 98.0 2018-031D OBJECT D CHINA 631 647 98.0 2018-031E OBJECT E CHINA 631 697 98.0	2018-030J	IRIDIUM 142	USA	607	626	86.7		
2018-031B OBJECT B CHINA 634 642 98.0 2018-031C OBJECT C CHINA 639 642 98.0 2018-031D OBJECT D CHINA 639 642 98.0 2018-031E OBJECT D CHINA 641 647 98.0								
2018-031C OBJECT C CHINA 639 642 98.0 2018-031D OBJECT D CHINA 641 647 98.0 2018-031E OBJECT E CHINA 631 697 98.0								
2018-031E OBJECT E CHINA 631 697 98.0	2018-031C	OBJECT C	CHINA	639	642	98.0		
		OBJECT E		631				
2018-031F OBJECT F CHINA 471 648 78.1 2018-031G OBJECT G CHINA 639 645 98.0	2018-031F 2018-031C	OBJECT F	CHINA	491	648	98.1		
2018-031H OBJECT H CHINA 593 647 98.1	2018-031H	OBJECT H	CHINA	593	647	98.1		
2018-031J OBJECT J CHINA 639 645 98.0 * Payload currently unresponsive	2018-031J		CHINA	639	645	98.0		

* Payload currently unresponsive.

Ń